

CITY OF DULUTH

Community Planning Division

411 W 1st St, Rm 208 * Duluth, Minnesota 55802-1197

Phone: 218/730.5580 Fax: 218/723-3559

File Number	PL 18-02	25	Contact		John Kelley	, jkelley@duluthmn.gov
Туре	Vacation	of Utility Easement	Planning Cor	mmissio	on Date	April 10, 2018
Deadline	Application Date		March 2, 2018		60 Days	May 1, 2018
for Action	Date Extension Letter Mailed		March 20. 201	8	120 Days	June 30, 2018
Location of Subject						
Applicant	Don Olso	on	Contact			
Agent	Don Olso	on	Contact			
Legal Description		PID 010-4280-01080, 010-4	1280-01090			
Site Visit Date		March 30, 2018	Sign Notice Date		March 28, 2018	
Neighbor Letter Date		March 26, 2018	Number of Letters Sent 19		9	

Proposal

Applicant proposes to vacate the entire 10' wide utility easement running west of Missouri Avenue and south of Chester Way. The applicant is requesting the vacation to increase buildable area for a house.

	Current Zoning	Existing Land Use	Future Land Use Map Designation
Subject	R-1	Residential	Traditional Neighborhood
North	R-1	Residential	Traditional Neighborhood
South	R-1	Residential	Traditional Neighborhood
East	R-1	Chester Way	Traditional Neighborhood
West	R-1	Residential	Traditional Neighborhood

Summary of Code Requirements

Vacation of public rights of way and/or easements require a Planning Commission public hearing with a recommendation to City Council. City Council action is to approve or deny by resolution. Resolutions approving either a full or partial vacation require a 6/9's vote of the council.

UDC Section 50-37.6C. The Planning Commission shall review the proposed vacation, and the council shall approve the proposed vacation, or approve it with modifications, if it determines that the street, highway or easement proposed for vacation:

- 1. Is not and will not be needed for the safe and efficient circulation of automobiles, trucks, bicycles or pedestrians or the efficient supply of utilities or public services in the city;
- 2. Where the street terminates at a waterfront or shoreline, the street is not and will not be needed to provide pedestrian or recreational access to the water;
- 3. Is not otherwise needed to promote the public health, safety or welfare of the citizens of Duluth.

PC Packet April 10, 2018

Comprehensive Plan Governing Principle and/or Policies and Current History (if applicable):

Governing Principle #7 – Create and maintain connectivity: Utility easements are used to connect the utility infrastructure and provide services to nearby sites.

Future Land Use – Traditional Neighborhood: Characterized by grid or connected street pattern, houses oriented with shorter dimension to the street and detached garages, some with alleys. Limited commercial, schools, churches, and home-businesses. Parks and open space areas are scattered through or adjacent to the neighborhood. Includes many of Duluth's older neighborhoods, infill projects and neighborhood extensions, and new traditional neighborhood areas.

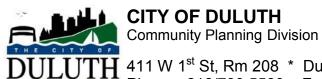
Review and Discussion Items

Staff finds that:

- 1) Applicant is proposing to vacate a 10' foot wide existing utility easement along the southerly lot line of Lot 18 of the Superior View Addition to Duluth Platt.
- 2) Applicant has coordinated with City Engineering for the vacation of the 10' foot wide utility easement. This easement is not and will not be needed for the supply of utilities or public services in the city, and as a dedicated utility easement, could not be used for other purposes.
- 3) The utility easement to be vacated is not otherwise needed to promote the public health, safety, or welfare of the citizens of Duluth.
- 4) No public, agency, or City comments have been received.
- 5) Vacations of streets and easement lapse unless the vacation is recorded with the county recorder within 90 days after final approval. The vacation recording is facilitated by the City of Duluth.

Staff Recommendation

Based on the above findings, Staff recommends that the Planning Commission recommend approval of the vacation of the 10 foot wide utility easement, as shown in the exhibit from ALTA.



411 W 1st St, Rm 208 * Duluth, Minnesota 55802-1197

Phone: 218/730.5580 Fax: 218/723-3559

File Number	PL 18-02	26	Contact	John Kelle	ey, jkelley@duluthmn.gov
Туре	Vacation	of Alley	Planning Co	mmission Date	April 10, 2018
Deadline for Action	Application Date		March 2, 2018	March 2, 2018 60 Days	May 1, 2018
	Date Extension Letter Mailed		March 20. 201	8 120 Days	S June 30, 2018
Location of Subject					
Applicant	Don Olso	on	Contact		
Agent	Don Olso	on	Contact		
Legal Description PID 010-4280-01110, 0		PID 010-4280-01110, 010-	4280-01090		
Site Visit Date		March 30, 2018	Sign Notice I	Date	March 28, 2018
Neighbor Letter Date		March 26, 2018	Number of Letters Sent 19		19

Proposal

Applicant proposes to vacate the entire 15' wide platted alley running west of Missouri Avenue and between Chester Way and West College Street. The applicant is requesting the vacation to increase buildable width of their adjacent property to build a garage and/or build a house on the adjacent parcels to the north.

	Current Zoning	Existing Land Use	Future Land Use Map Designation
Subject	R-1	Residential	Traditional Neighborhood
North	R-1	Residential	Traditional Neighborhood
South	R-1	Residential	Traditional Neighborhood
East	R-1	Vacant land	Traditional Neighborhood
West	R-1	Residential	Traditional Neighborhood

Summary of Code Requirements

Vacation of public rights of way and/or easements require a Planning Commission public hearing with a recommendation to City Council. City Council action is to approve or deny by resolution. Resolutions approving either a full or partial vacation require a 6/9's vote of the council.

UDC Section 50-37.6C. The Planning Commission shall review the proposed vacation, and the council shall approve the proposed vacation, or approve it with modifications, if it determines that the street, highway or easement proposed for vacation:

- 1. Is not and will not be needed for the safe and efficient circulation of automobiles, trucks, bicycles or pedestrians or the efficient supply of utilities or public services in the city;
- 2. Where the street terminates at a waterfront or shoreline, the street is not and will not be needed to provide pedestrian or recreational access to the water:
- 3. Is not otherwise needed to promote the public health, safety or welfare of the citizens of Duluth.

PC Packet April 10, 2018

Comprehensive Plan Governing Principle and/or Policies and Current History (if applicable):

Governing Principle #7 – Create and maintain connectivity.

Future Land Use – Traditional Neighborhood: Characterized by grid or connected street pattern, houses oriented with shorter dimension to the street and detached garages, some with alleys. Limited commercial, schools, churches, and home-businesses. Parks and open space areas are scattered through or adjacent to the neighborhood. Includes many of Duluth's older neighborhoods, infill projects and neighborhood extensions, and new traditional neighborhood areas.

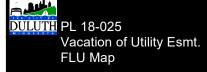
Review and Discussion Items

Staff finds that:

- 1) Applicant is proposing to vacate the entire width and length of an existing unimproved platted alley located west of Missouri Avenue and between Chester Way and West College Street.
- 2) The alley is platted but has never been developed or needed for a public purpose.
- 3) All properties abutting the alley have access via an existing public streets.
- 4) This right of way is not otherwise needed to promote the public health, safety, or welfare of the citizens of Duluth.
- 5) No agency, public or City comments have been received.
- 6) Vacations of streets lapse unless the vacation is recorded with the county recorder within 90 days after final approval. The vacation recording is facilitated by the City of Duluth.

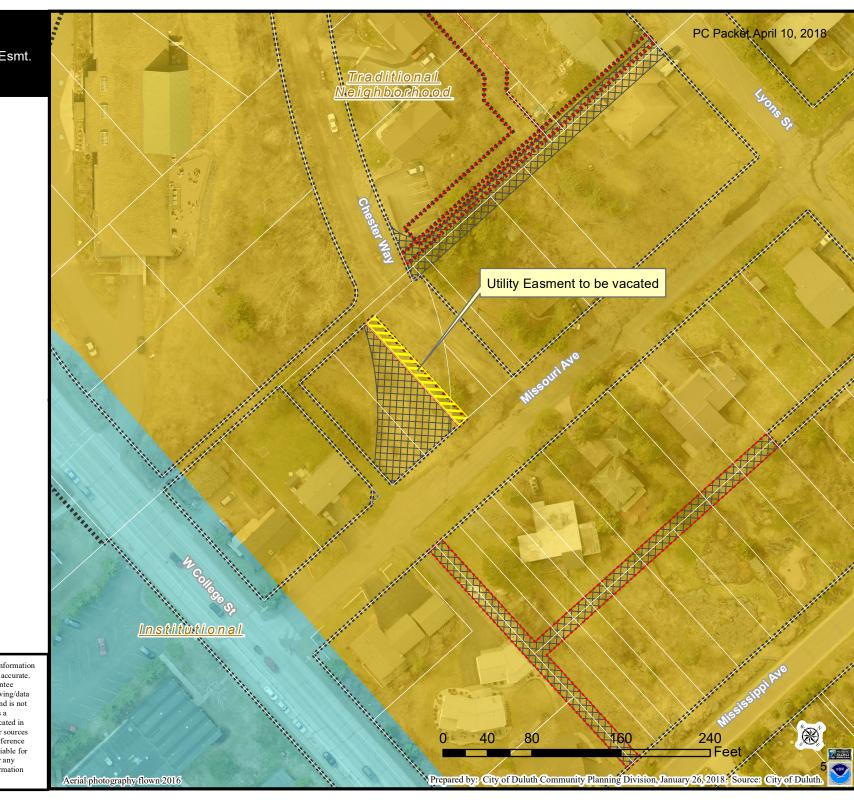
Staff Recommendation

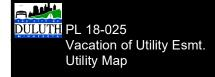
Based on the above findings, Staff recommends that the Planning Commission recommend approval of the vacation of the 15-foot-wide alley easement, as shown in the exhibit from ALTA.





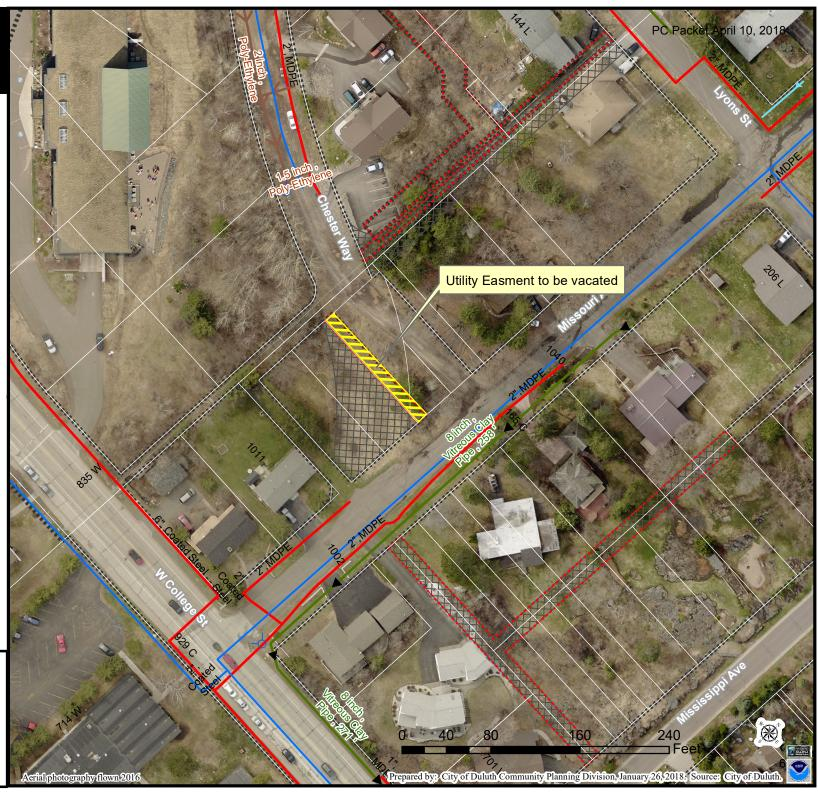
The City of Duluth has tried to ensure that the information contained in this map or electronic document is accurate. The City of Duluth makes no warranty or guarantee concerning the accuracy or reliability. This drawing/data is neither a legally recorded map nor a survey and is not intended to be used as one. The drawing/data is a compilation of records, information and data located in various City, County and State offices and other sources affecting the area shown and is to be used for reference purposes only. The City of Duluth shall not be liable for errors contained within this data provided or for any damages in connection with the use of this information contained within.







The City of Duluth has tried to ensure that the information contained in this map or electronic document is accurate. The City of Duluth makes no warranty or guarantee concerning the accuracy or reliability. This drawing/data is neither a legally recorded map nor a survey and is not intended to be used as one. The drawing/data is a compilation of records, information and data located in various City, County and State offices and other sources affecting the area shown and is to be used for reference purposes only. The City of Duluth shall not be liable for errors contained within this data provided or for any damages in connection with the use of this information contained within.



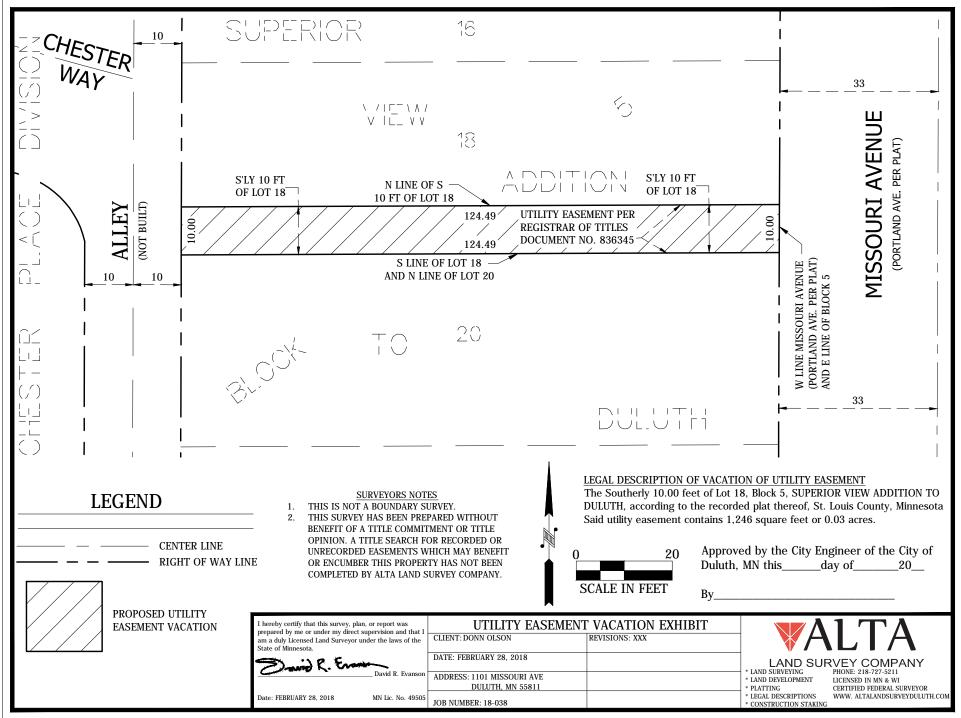


PL 18-026 Vacation of Alley Zoning Map

Legend
Right-of-Way Type
Road or Alley ROW
Utility Easement
Other Easement
Zoning Boundaries

052000070 42800401800, 2018 052000165 ,052000120 428001040 052000110 052000090 428001080 Alley to be vacated 428001090 428001110 428000870 DEDICATED **DEDICATED ROW** 428001100 271003790 428000930 50 100 428000 Feet Prepared by: City of Duluth Community Planning Division, January 26, 2018. Source: City of Duluth. Aerial photography flown 2016

The City of Duluth has tried to ensure that the information contained in this map or electronic document is accurate. The City of Duluth makes no warranty or guarantee concerning the accuracy or reliability. This drawing/data is neither a legally recorded map nor a survey and is not intended to be used as one. The drawing/data is a compilation of records, information and data located in various City, County and State offices and other sources affecting the area shown and is to be used for reference purposes only. The City of Duluth shall not be liable for errors contained within this data provided or for any damages in connection with the use of this information contained within.



LEGAL DESCRIPTION OF VACATION OF RIGHT OF WAY

All that part of the platted alley right of way lying within Block 5, SUPERIOR VIEW ADDITION TO DULUTH, according to the recorded plat thereof, St. Louis County, Minnesota described as follows:

Beginning at the Northeast corner of Lot 28, said Block 5; thence West, along the South line of said alley, said line also being the North line of Lots 26, 27, and 28, said Block 5 for a distance of 134.53 feet to the Northwest corner of said Lot 2; thence North, along the West line of said SUPERIOR VIEW ADDITION TO DULUTH 15.00 feet to the intersection with the Westerly extension of the North line of said alley, said line also being the South line of Lot 22, said Block 5; thence East, along said Westerly extension and along said North line of the alley, said line also being the South line of Lot 22 for a distance of 134.49 feet to the Southeast corner of said Lot 22; thence South, along the West line of Missouri Avenue (Portland Ave. per plat), said line also being the East line of said Block 5 for a distance of 15.00 feet to the point of beginning.

Said right of way contains 2,018 square feet or 0.05 acres.

SURVEYORS NOTES

- THIS IS NOT A BOUNDARY SURVEY.
- 2. THIS SURVEY HAS BEEN PREPARED WITHOUT BENEFIT OF A TITLE COMMITMENT OR TITLE OPINION. A TITLE SEARCH FOR RECORDED OR UNRECORDED EASEMENTS WHICH MAY BENEFIT OR ENCUMBER THIS PROPERTY HAS NOT BEEN COMPLETED BY ALTA LAND SURVEY COMPANY.

I hereby certify that this survey, plan, or report was prepared by me or under my direct supervision and that I am a duly Licensed Land Surveyor under the laws of the State of Minnesota.	
David R. Evanson	-

David R. E	David R. Evanson
Date: FEBRUARY 28, 2018	MN Lic. No. 49505

at I	RIGHT OF WAY VACATION EXHIBIT			
ie i	CLIENT: DONN OLSON	REVISIONS: XXX		
	DATE: FEBRUARY 28, 2018	SHEET 1 OF 2		
son	ADDRESS: 1101 MISSOURI AVE DULUTH, MN 55811			
505	DULUTH, MIN 55811			
ວບວ	JOB NUMBER: 18-038			



LAND SURVEY COMPANY
* LAND SURVEYING PHONE: 218-727-5211
* LAND DEVELOPMENT LICENSED IN MN & WI

* PLATTING CERT

* LEGAL DESCRIPTIONS WWV

* CONSTRUCTION STAKING

PHONE: 218-727-5211 LICENSED IN MN & WI CERTIFIED FEDERAL SURVEYOR WWW. ALTALANDSURVEYDULUTH.COM

LEGAL DESCRIPTION OF VACATION OF RIGHT OF WAY

All that part of the platted alley right of way lying within Block 5, SUPERIOR VIEW ADDITION TO DULUTH, according to the recorded plat thereof, St. Louis County, Minnesota described as follows:

Beginning at the Northeast corner of Lot 28, said Block 5; thence West, along the South line of said alley, said line also being the North line of Lots 26, 27, and 28, said Block 5 for a distance of 134.53 feet to the Northwest corner of said Lot 2; thence North, along the West line of said SUPERIOR VIEW ADDITION TO DULUTH 15.00 feet to the intersection with the Westerly extension of the North line of said alley, said line also being the South line of Lot 22, said Block 5; thence East, along said Westerly extension and along said North line of the alley, said line also being the South line of Lot 22 for a distance of 134.49 feet to the Southeast corner of said Lot 22; thence South, along the West line of Missouri Avenue (Portland Ave. per plat), said line also being the East line of said Block 5 for a distance of 15.00 feet to the point of beginning.

Said right of way contains 2,018 square feet or 0.05 acres.

SURVEYORS NOTES

- . THIS IS NOT A BOUNDARY SURVEY.
- 2. THIS SURVEY HAS BEEN PREPARED WITHOUT BENEFIT OF A TITLE COMMITMENT OR TITLE OPINION. A TITLE SEARCH FOR RECORDED OR UNRECORDED EASEMENTS WHICH MAY BENEFIT OR ENCUMBER THIS PROPERTY HAS NOT BEEN COMPLETED BY ALTA LAND SURVEY COMPANY.

I hereby certify that this survey, plan, or report was prepared by me or under my direct supervision and that I am a duly Licensed Land Surveyor under the laws of the State of Minnesota.
David R. Evanson

Date: FEBRUARY 28, 2018

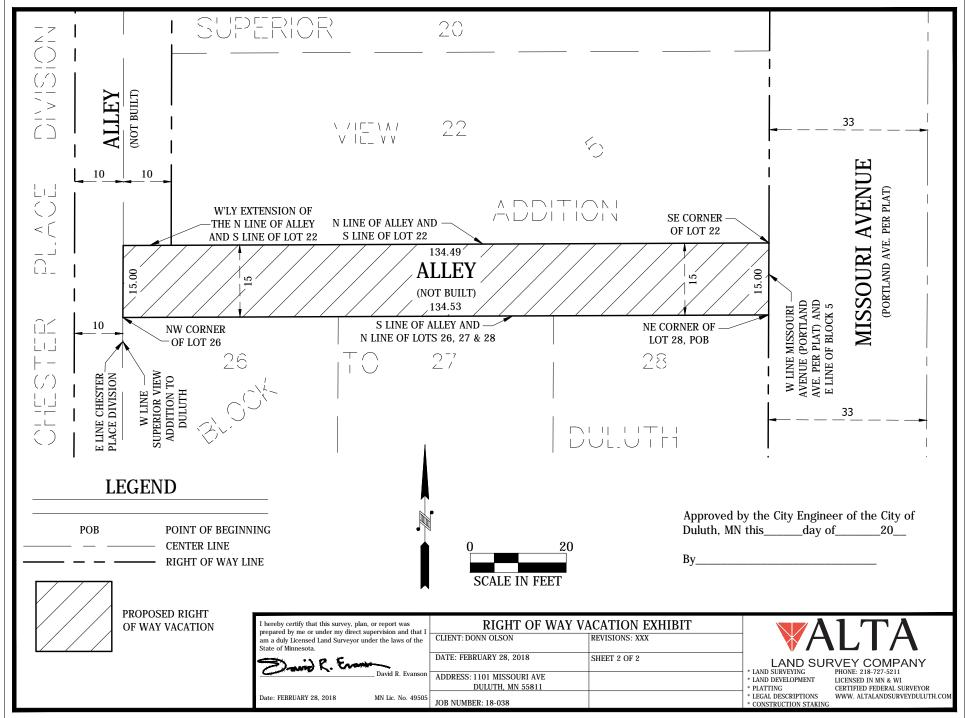
or report was spervision and that I	RIGHT OF WAY VACATION EXHIBIT			
der the laws of the	CLIENT: DONN OLSON	REVISIONS: XXX		
<u> </u>	DATE: FEBRUARY 28, 2018	SHEET 1 OF 2		
David R. Evanson	ADDRESS: 1101 MISSOURI AVE DULUTH, MN 55811			
MN Lic. No. 49505	JOB NUMBER: 18-038			



LAND SURVEY COMPA * LAND SURVEYING PHONE: 218-727-5211 * LAND DEVELOPMENT LICENSED IN MN & WI

* PLATTING * LEGAL DESCRIPTIONS * CONSTRUCTION STAKING

PHONE: 218-727-5211 LICENSED IN MN & WI CERTIFIED FEDERAL SURVEYOR WWW. ALTALANDSURVEYDULUTH.CO!



I Fracy R Fairchild surveyor, do hereby certify that I have made a survey of the Property represented on this Plat of Superior View addition to Debuth for the Proprietors thereof, That I have comparred the Plat of said addition with the data of the survey so made by hie and that the same is in all things a true and correct plat of said survey, That stone monuments to guid in future surveys have been placed at the Southerly corners of said addition Fracy R Fairchild Surveyor State of Minnesota Jos DE it Remembered that on this 1st day of St Louis County I December QD 1887 before me personally appearing came Fracy R Fairchild to me well known to be the identical person who Executed the foregoing certificate and he acknowledged that he Executed the same as his free Saint Louis County Thim act and deld Know all men by these Presents that B.J. Randall and Eva L Randall his wife, a R Walker and Hattie Walker his wife & a mc Larty and Ironora h the tarty his wife John I toilson owners of the following described land in Saint Louis County Min to wit; The Southeast quarter of the northeast One quarter of Section Fifteen in Township so north of Range 14 West of the Fourth Principal meridian have caused the same to be surveyed and a plat thereof to be made to be known and called Superior Verior addition to Duluth in accordance with the provisions of Chapter 29 of the General Statutes of 1878 of the State of Minnesota, now therefore the above named persons do hereby ratify and confirm said plat Kerelo annexed as the Superior View addition to Duluth and sign real and Execute the same and dedicate to Rublic use the Stricts arrives and alleys therron undicated Executed in Prosence of B.J. Randall (seal) Frank a Ross pasto the Signatures of Eva L Randall 12 W Lowis SBI Randall + Eval Randall Seal a. R. Walker M. C. Hall (Witnesses as to Walker (scal) Hattie Walker RSKimball and Hattie Walker (seal D.a. Mc Lasty Da McLarto (scal) Tronoval Metarly + John Thilson Signed in Presence of Leonora to Micharly (srae) John J. Wilson a.J. Valstid + E.L. Rice (stal)

State of Wisconsin 455 On this 30th day of march 1888 before me Douglas County I prisonally came B.T. Randall and Eva L. Randall his wife to me well known to be the identical persons who executed the foregoing certificate and they acknowledged that they executed the same as their free act and deed (Jed) Frank & Ross notary Rublic Douglass County Aus State of municipala 1955 Saint Louis County I On this 31 t day of march 1888 Fefore me personally come a.R. Walker and Hattie Walker his wife to me well known to be the identical persons who executed the foregoing certificate and they acknowledged that they executed the same as their free ast and deed. In a Hall holary Rublic faint Louis County murm. State of munesota Itellow medicin County I On this 26" day of December 1887 Fefore me personally came Da Modarly and dronora h modarly his wife and John T. Wilson unmarried to me well known to be the identical persons who executed the foregoing certificate and they acknowledged that they executed the same as their free (Joe Gellow medicine County Minn. This is to Certify that the laxes are fully paid to dale on the SE1/4 of ME1/4 of Sic 15 Frop 36 h of Range 14 W of 4 P. M. Aulith min april 2 1888 James a Smith County Quedelor office of Register of DEEds Stale of Mimesola

County of St Louis I hereby certify that the within Plat was filled in this office on the 2nd day of april a. A. 1888. at 11 a. In and was duly recorded in Book B of Plate Frank Buske fr pagr. 413 Register of Deeds

By h. a Frankast Deputy.

SUPERIOR VIEW. ADDITION TO DULUTH

SAINT LOUIS CO. MINN.

S.E'/4 OF	NE/4 SIS. T.SO RI4		Chill Lools C	
4 17443'	May and + ROCHESTER	66 124,43 16 124,43	66' 124.43' 16 124.45' 66' 124.45' 3	À.
8	\$ \\ \ \ \ \ \ \ \ \ \ \ \ \ \ \ \ \ \	1 5 6 3	1	
12 , ES 195 18 18 18 18 18 18 18 18 18 18 18 18 18	13 14 1	1 9 10 : 1 12 : 1 13 9 14 : 1 15 16 :	XX 9 10 . 4 . 9 . 10 . 12 . 11 . 12 . 11 . 12 . 11 . 15 . 16	. 64
20 ; 72 ; 24 ;	· 17	: 17 18 : : 19 20 : : 21 22 : : 23 24 :	: 17 18 : 17 18 : 17 19 20 : 19 21 21 23 24 : 23 24 : 23	562,64
26 : 28 ° 3 7 724.48 7 7 124.48 7 124.48 7 124.48	25 26 3 27 28 3 12448 12448 LYONS	26 27 28 0 2 28 0 124.48 124.48 124.48	25 26 : 25 25 3 27 24,48 ST.	
4 3	2 18 1 Q Q 10 1 Q Q	2 2 2 2 2 2 2 2 2 2 2 2 2 2 2 2 2 2 2	2	
5	N	1 9 10 1 1 12 12 1 1 13 14 1 1 15 16 1	9 10 2 9	
20 1	SS/W	: 17 18 : 19 20 : EX	17 18 17 18 17 18 17 18 19 19 19 19 19 19 19 19 19 19 19 19 19	
26 27 288	6' 19119	223 24 25 26 27 283 44.18	223 24 25 26 27 283 44.18	
Mon. 2	GENEVA	7328.35'	ST	lon.