

411 West First Street, Room 2010 * Duluth, Minnesota 55802-1194 Phone: 218/730-5240 Fax: 218/730-5901

File Number	PL 18-060		Contact		Chris Lee, clee@duluthmn.gov		
Туре	Concurrent Use Permit		Planning Commission Date		ssion Date	June 12, 2018	
Deadline	Application Date		May 8, 2018	May 8, 2018		July 7, 2018	
for Action	Date Extension Letter Mailed		May 8, 2018		120 Days	September 5, 2018	
Location of S	ubject	6001 East Superior Street					
Applicant	Scalzo A	rchitects	Contact wscalzo		@scalzoarchitects.com		
Agent			Contact				
Legal Description		See attached					
Site Visit Date		June 1, 2018	Sign Notic	Sign Notice Date		May 29, 2018	
Neighbor Letter Date		N/A	Number o	Number of Letters Sent		N/A	

Proposal

The applicant is requesting a concurrent use permit to accommodate the wall of an existing structure that is located in the public right of way. Two corners on the south side of the structure cross the parcel boundary and into the public right of way.

	Current Zoning	Existing Land Use	Future Land Use Map Designation
Subject	F-2	Veterinary Clinic	Neighborhood Mixed Use
North	R-1	Residential	Neighborhood Mixed Use
South	F-2	Residential	Neighborhood Mixed Use
East	F-2	Residential	Neighborhood Mixed Use
West	F-2	Residential	Neighborhood Mixed Use

Summary of Code Requirements

UDC Section 50-37.7C. The planning commission shall review the application, and council shall approve the application or approve it with modifications, if it determines that:

- 1) The proposed concurrent use will not harm or inconvenience the health, safety and general welfare of the city;
- 2) Any proposed skywalk will significantly improve the circulation of pedestrians in the city without exposure to weather conditions;
- 3) No portion of a public easement proposed for use is being physically used or occupied by the public.

Comprehensive Plan Governing Principle and/or Policies and Current History (if applicable):

Governing Principle #5 – Strengthen Neighborhoods: The present city is an historical amalgam of villages and other independent units of government, contributing to the present condition of Duluth being strongly defined by its neighborhoods. This condition should be reinforced through land use, transportation and public service delivery patterns which strengthen neighborhood identity. New institutional expansions, major public infrastructure or large commercial or industrial uses should not divide historic neighborhood patterns.

Governing Principle #7 – Create and Maintain Connectivity: Rights of way are an important component of vehicular, pedestrian, and infrastructure connectivity, and those needs must be considered when granting a concurrent use permit.

Future Land Use – Neighborhood Mixed Use: Characterized by grid or connected street pattern ... Limited commercial, schools, churches, and home businesses. Parks and open space areas are scattered through or adjacent to the neighborhood.

Review and Discussion Items

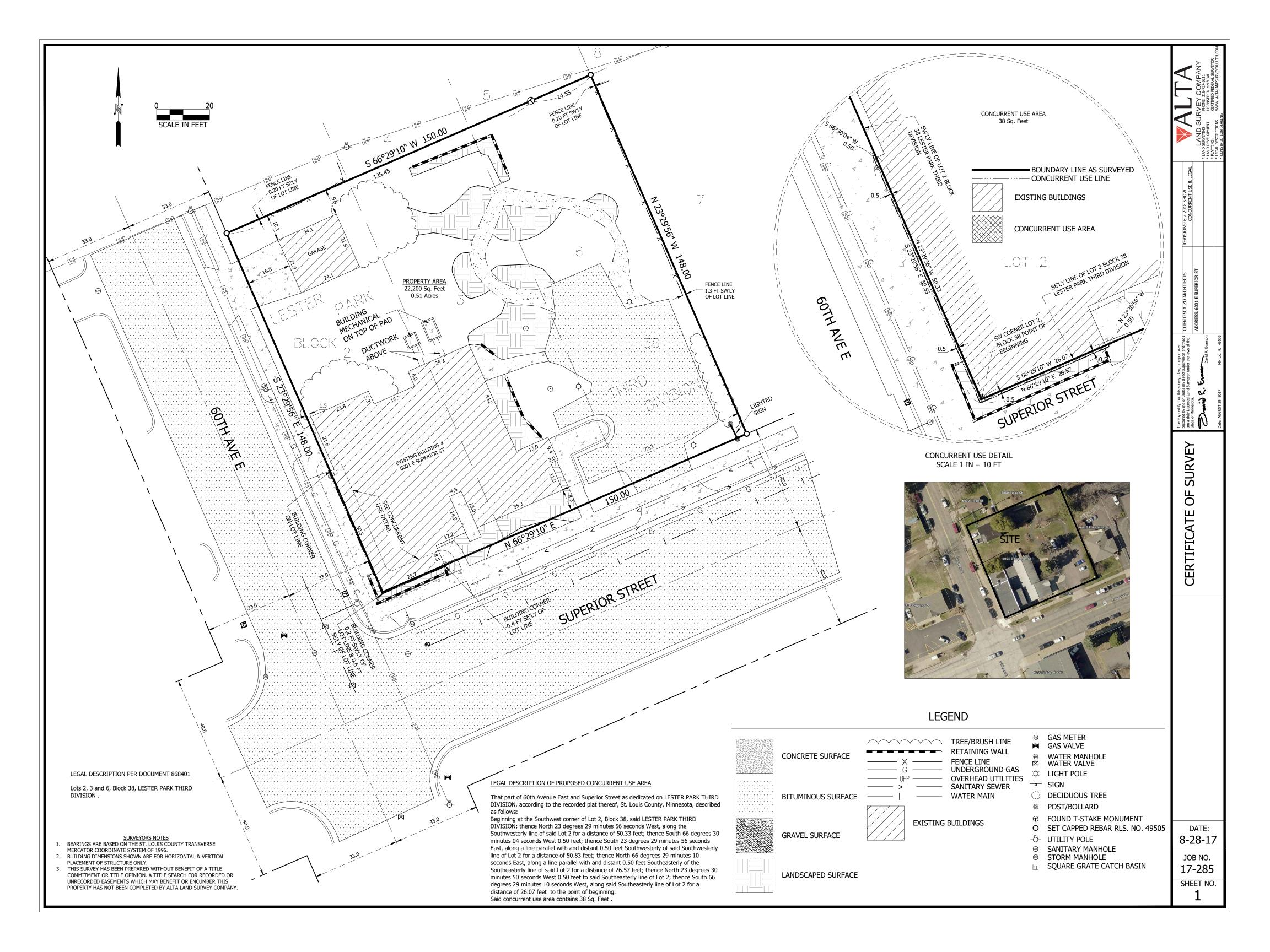
Staff finds that:

- 1) The area that is proposing to be concurrently used is approximately 25.7 feet along Superior Street starting at the corner of 60th Ave E and Superior Street.
- 2) The property was granted a variance (PL 17-131) from form district standards to construct a new addition closer to the lot line (.5') then required (5'-10').
- 3) The proposed concurrent use will not harm or inconvenience the health, safety, and general welfare of the city.
- 4) Concurrent Use Permits are approved by the City Council via an ordinance. Unlike street right of way vacations, concurrent use permits are not recorded at the County as they are voidable agreements between the city and property owners. The City of Duluth requires holders of Concurrent Use Permits to obtain liability insurance to indemnify the City against occurrences in the right of way.
- 5) No public, agency, or City comments have been received.
- 6) Per UDC Sec. 50-37.1.N, approved concurrent use permits lapse if the project or activity authorized by the permit has not begun within one year.

Staff Recommendation

Based on the above findings, Staff recommends that Planning Commission recommend approval of the concurrent use permit with one conditions:

1) Any alterations to the approved plans that do not alter major elements of the plan may be approved by the Land Use Supervisor without further planning commission approval; however, no such administrative approval shall constitute a variance from the provisions of Chapter 50.





PL 18-060: CUP 6001 E Superior St




Legend

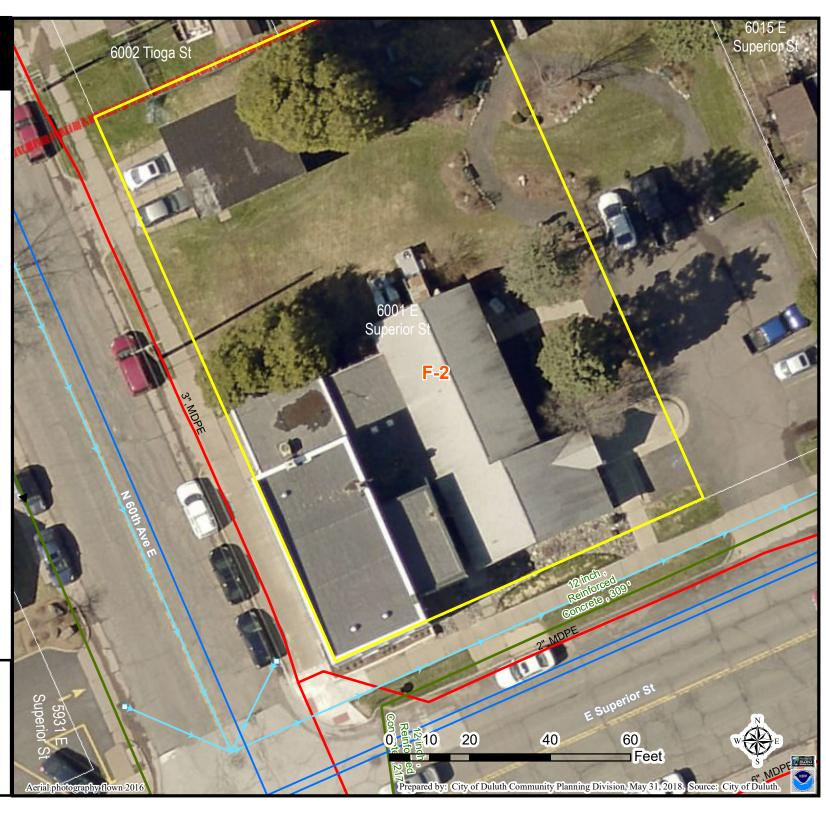
The City of Duluth has tried to ensure that the information contained in this map or electronic document is accurate. The City of Duluth makes no warranty or guarantee concerning the accuracy or reliability. This drawing/data is neither a legally recorded map nor a survey and is not intended to be used as one. The drawing/data is a compilation of records, information and data located in various City, County and State offices and other sources affecting the area shown and is to be used for reference purposes only. The City of Duluth shall not be liable for errors contained within this data provided or for any damages in connection with the use of this information contained within.

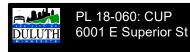


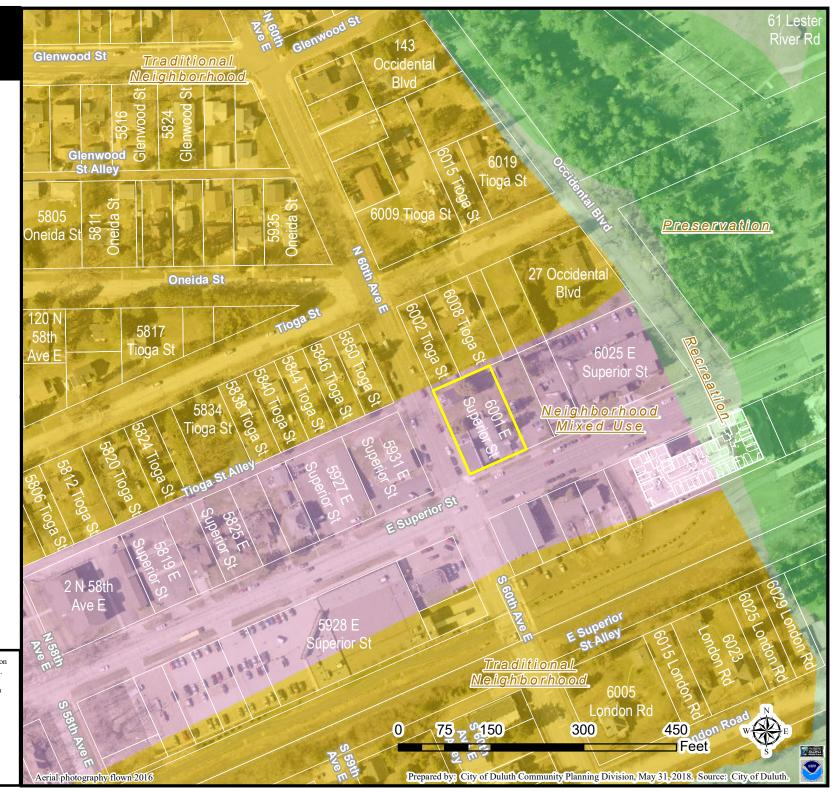
PL 18-060: CUP 6001 E Superior St



The City of Duluth has tried to ensure that the information contained in this map or electronic document is accurate. The City of Duluth makes no warranty or guarantee concerning the accuracy or reliability. This drawing/data is neither a legally recorded map nor a survey and is not intended to be used as one. The drawing/data is a compilation of records, information and data located in various City, County and State offices and other sources affecting the area shown and is to be used for reference purposes only. The City of Duluth shall not be liable for errors contained within this data provided or for any damages in connection with the use of this information contained within.







Legend

The City of Duluth has tried to ensure that the information contained in this map or electronic document is accurate. The City of Duluth makes no warranty or guarantee concerning the accuracy or reliability. This drawing/data is neither a legally recorded map nor a survey and is not intended to be used as one. The drawing/data is a compilation of records, information and data located in various City, County and State offices and other sources affecting the area shown and is to be used for reference purposes only. The City of Duluth shall not be liable for errors contained within this data provided or for any damages in connection with the use of this information contained within.



