

CITY OF DULUTH

Planning and Development Division

411 W 1st St, Rm 110 * Duluth, Minnesota 55802-1197 Phone: 218/730.5580

File Number	PL 19-0)31	Contact		Kyle Deming	g	
Туре	Vacation of street with retention of utility easement over part of vacation area		Planning Commission Date		sion Date	May 14, 2019	
Deadline for Action	Application Date		April 2, 2019 60 Days		June 1, 2019		
	Date Extension Letter Mailed		May 2, 2019 120 Days		120 Days	July 31, 2019	
Location of S	ubject	Oakland Avenue between Gol	d Street and	Marylar	d Street		
Applicant	City of Duluth, Parks Department		Contact	Jim Sh	Shoberg		
Agent			Contact				
Legal Descrip	otion	See attached	1				
Site Visit Date	9	May 2, 2019	Sign Notice Date		N	May 2, 2019	
Neighbor Letter Date		May 2, 2019	Number of Letters Sent		s Sent ¹	10	

Proposal

The applicant is requesting the vacation of Oakland Avenue between Gold Street and Maryland Street while retaining a utility easement over a portion of the vacation area. The purpose is to provide contiguous ownership by the University of Minnesota Duluth.

	Current Zoning	Existing Land Use	Future Land Use Map Designation
Subject	MU-I/R-2/R-1/R-C	Nature Area and UMD parking	Institutional/Traditional Nbhd./Open Space
North	R-1	Nature Area and Residential	Open Space
South	MU-I/R-2	UMD parking	Institutional/Urban Residential
East	R-2/R-1/R-C	Nature Area	Traditional Nbhd./Open Space
West	MU-I/R-C	UMD housing and Nature Area	Institutional/Open Space

Summary of Code Requirements

Vacation of public rights of way and/or easements require a Planning Commission public hearing with a recommendation to City Council. City Council action is to approve or deny by resolution. Resolutions approving either a full or partial vacation require a 6/9's vote of the council.

UCD Sec. 50-37.6.C – The Planning Commission shall review the proposed vacation, and Council shall approve the proposed vacation, or approve it with modifications, if it determines that the street, highway, or easement proposed for vacation:

- 1. Is not and will not be needed for the safe and efficient circulation of automobiles, trucks, bicycles, or pedestrians or the efficient supply of utilities or public services in the city;
- 2. Where the street terminates at a waterfront or shoreline, the street is not and will not be needed to provide pedestrian or recreational access to the water;
- 3. Is not otherwise needed to promote the public health, safety, or welfare of the citizens of Duluth.

Comprehensive Plan Governing Principle and/or Policies and Current History (if applicable):

Governing Principle #5 – Promote reinvestment in neighborhoods.

Governing Principle #8 – Encourage mix of activities, uses, and densities.

Governing Principle #10 – Take actions that enhance the environment, economic, and social well-being of the community.

History:

PL 14-168 Proposed vacation of Oakland Avenue from Maryland Street to half a block south of Worth Street denied by City Council on February 23, 2014 (Res. 15-0110) because the Council wanted to retain the right of way for possible pedestrian or bicycle purposes related to the construction of the Duluth Traverse and to prevent the creation of a dead end street.

PL 14-166 Vacation of 1/2 block long section of Worth Street near Bayview Avenue approved by City Council

PL 14-167 Vacation of Bayview Avenue between Worth Street and 1 block north approved by City Council

Review and Discussion Items

Staff finds that:

- 1) The applicant is requesting vacation of a three block long section of Oakland Avenue north of Gold Street and south of Maryland Street. They are also requesting retention of a utility easement over the west 20 feet of the section from Gold Street to Halsey Street alley to cover an existing natural gas distribution line.
- 2) UMD is the owner of land on both sides of the proposed vacation area and has located trails associated with Bagley Nature Area on the north half of the vacation area. On the south half UMD has constructed parking and a driveway into the Oakland Apartments on-campus housing.
- 3) The same section of Oakland Avenue was proposed for vacation in 2014 (PL 14-168) and the City Council denied the vacation to reserve the right of way for the potential construction of the Duluth Traverse mountain bike trail. Additional trail planning has been completed and it has been determined that this right of way is not needed for the Duluth Traverse.
- 4) Aside from the natural gas pipe, there are no public improvements in the proposed vacation area and there are no plans to extend road, trail, or utility improvements in the proposed vacation area. The vacation area is not needed for the efficient supply of utilities or public services in the city, nor for the promotion of public health, safety, or welfare of the citizens of Duluth.
- 5) No additional private development is planned in the area as UMD is the owner of the property on both sides of the vacation area. Additionally, street extensions are not planned as the portion of Oakland Avenue north of Maryland Avenue has previously been vacated and extending a roadway in this area would require dedication of a replacement roadway easement and a bridge over West Branch of Tischer Creek, a trout stream. There is an existing north-south collector street three blocks east (Carver Avenue) that conveys traffic between Saint Marie Street and Arrowhead Road.
- 6) No public or agency comments have been received to date.
- 7) Vacations of rights of way and easements lapse unless the vacation is recorded with the county recorder within 90 days after final approval. The vacation recording is facilitated by the City of Duluth.

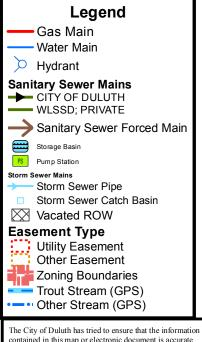
Staff Recommendation

Based on the above findings, staff recommends that Planning Commission recommend approval of the vacation of the street and retention of a utility easement as shown in the attached vacation exhibit, subject to the following condition:

1) The vacation and utility easement retention will lapse if the vacation is not recorded in the office of the Saint Louis County Recorder within 90 days of City Council approval of the vacation.



PL 19-031: Vacation of Oakland Ave. between Gold St. and Maryland St.



The City of Duluth has tried to ensure that the information contained in this map or electronic document is accurate. The City of Duluth makes no warranty or guarantee concerning the accuracy or reliability. This drawing/data is neither a legally recorded map nor a survey and is not intended to be used as one. The drawing/data is a compilation of records, information and data located in various City, County and State offices and other sources affecting the area shown and is to be used for reference purposes only. The City of Duluth shall not be liable for errors contained within this data provided or for any damages in connection with the use of this information contained within.

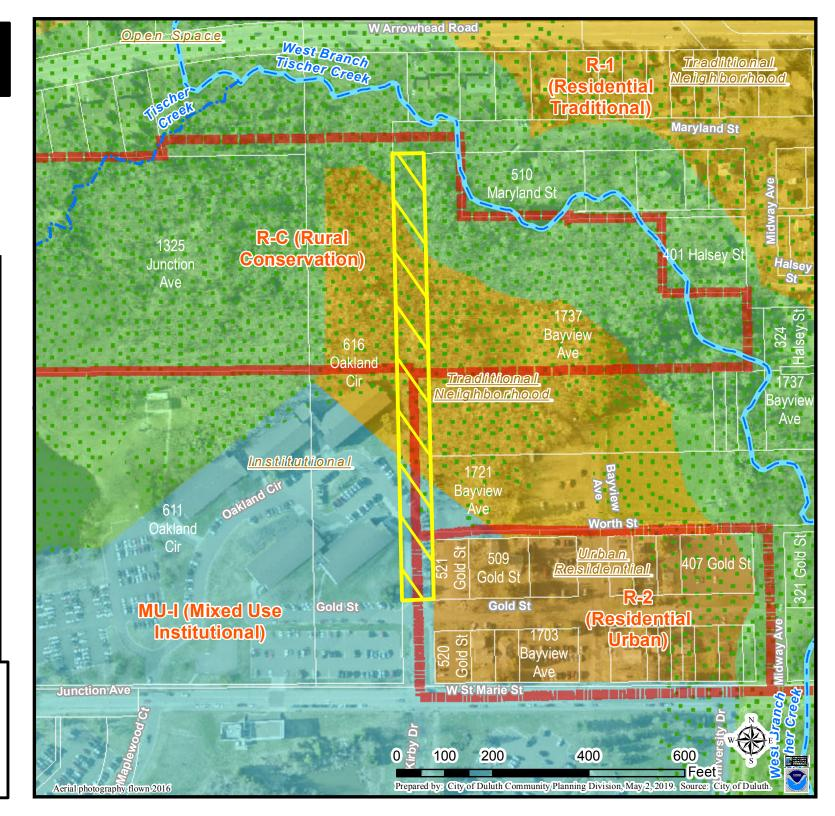


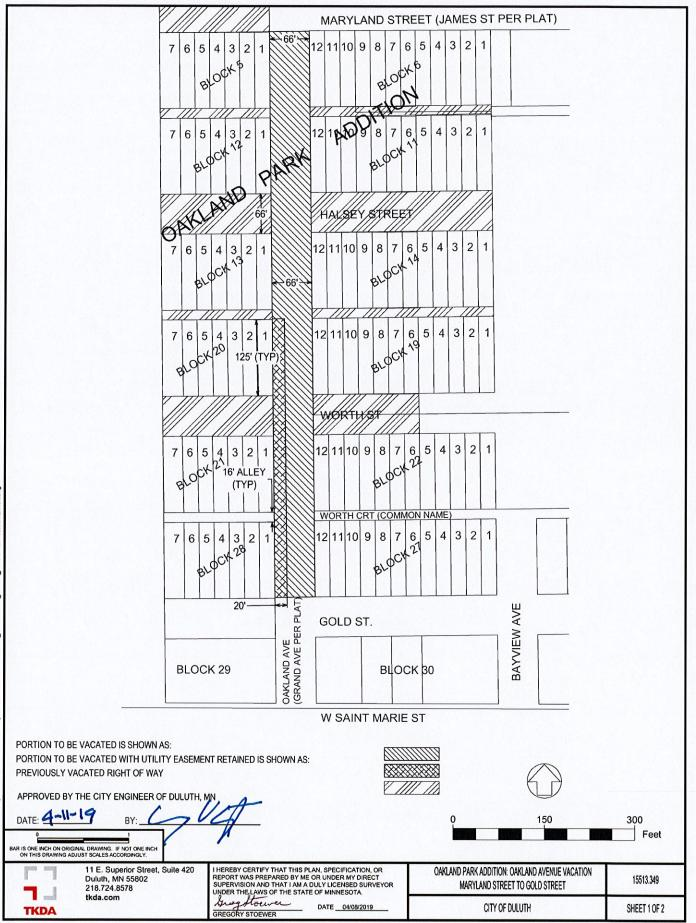


PL 19-031: Vacation of Oakland Ave. between Gold St. and Maryland St.



The City of Duluth has tried to ensure that the information contained in this map or electronic document is accurate. The City of Duluth makes no warranty or guarantee concerning the accuracy or reliability. This drawing/data is neither a legally recorded map nor a survey and is not intended to be used as one. The drawing/data is a compilation of records, information and data located in various City, County and State offices and other sources affecting the area shown and is to be used for reference purposes only. The City of Duluth shall not be liable for errors contained within this data provided or for any damages in connection with the use of this information contained within.





PLOT DATE: Apr 08, 2019-11:34am FILE NAME: P. Mermaniown-Office/Projecis/TKDA115513 Land Surveys15513.349 UMD DT Traillo4_Froduction/01_CAD'01_Xrels/U MD Vacation Exhibit.dw

Legal Description of Vacation:

That portion of Oakland Avenue (Grand Avenue per plat) of Oakland Park Addition according to the recorded plat thereof, St. Louis County, Minnesota, which lies between the south line of Maryland Street (James Street per plat) and the extension of the southern line of Block 27 Oakland Park Addition.

AND

Legal Description of Utility Easement to be Retained:

The western most 20 foot strip of said vacated Oakland Avenue (Grand Avenue per plat) which lies between the extension of the northern line of Block 20 and the extension of the southern line of Block 28 Oakland Park Addition is to be retained for utility easement purposes.

	1 IGINAL DRAWING, IF NOT ONE INCH ADJUST SCALES ACCORDINGLY.			
	11 E. Superior Street, Suite 420 Duluth, MN 55802 218.724.8578	A20 I HEREBY CERTIFY THAT THIS PLAN, SPECIFICATION, OR REPORT WAS PREPARED BY ME OR UNDER MY DIRECT SUPERVISION AND THAT I AM A DULY LICENSED SURVEYOR UNDER THE LAWS OF THE STATE OF MINNESOTA Way House DATE 04/08/2019 GREGORY STOEWER DATE 04/08/2019	OAKLAND PARK ADDITION: OAKLAND AVENUE VACATION Maryland street to gold street	15513.349
TKDA	tkda.com		CITY OF DULUTH	SHEET 2 OF 2