

# Planning & Development Division

Planning & Economic Development Department



Room 160 411 West First Street Duluth, Minnesota 55802

File Number	PL 19-094		Contact	Contact		Deming, kdeming@duluthmn.gov	
Туре	Interim Use Permit Renewal – Vacation Dwelling Unit		Planning Commission Date		August 13, 2019		
Deadline for Action	Application Date		July 8, 2019	July 8, 2019		September 6, 2019	
	Date Extension Letter Mailed		August 6, 2019		120 Days	November 5, 2019	
Location of Su	bject	1535 S. Lake Ave. (Park Point)					
Applicant	Steve and Heather Pitschka		Contact	hpitschk	hpitschka@yahoo.com		
Agent			Contact				
Legal Descript	ion	Lot 62, Upper Duluth, Lake Ave.	Division (010-	4380-0153	0)		
Site Visit Date		August 5, 2019	Sign Notice	Sign Notice Date		July 30, 2019	
Neighbor Letter Date		August 2, 2019	Number of	Number of Letters Sent 2		25	

## **Proposal**

This is a renewal for permit PL 13-029. Applicant proposes to continue to rent out the 4-bedroom house to groups in size up 9 people.

	Current Zoning	Existing Land Use	Future Land Use Map Designation
Subject	R-1	One-Family Dwelling	Traditional Neighborhood
North	R-1	One-Family Dwelling	Traditional Neighborhood
South	R-1	One-Family Dwelling	Traditional Neighborhood
East	R-1	Park	Open Space
West	R-1	One-Family Dwelling	Traditional Neighborhood

## **Summary of Code Requirements:**

UDC Section 50-19.8. Permitted Use Table. A Vacation Dwelling Unit is an Interim Use in the R-1 District.

UDC Sec. 50-37.10.B . . . Council shall make, a decision to adopt, adopt with modifications or deny the application based on the criteria in subsection C below. The . . . Council may impose appropriate conditions and safeguards, including but not limited to financial security pursuant to Section 50-37.1.P, a development agreement regarding the design, construction, and operation of the special use, to protect the Comprehensive Land Use Plan, to conserve and protect property and property values in the neighborhood and to ensure that all conditions of the special use permit will continue to meet.

UDC Sec. 50-37.10.E . . . the Council shall only approve an interim use permit, or approve it with conditions, if it determines that:

1. A time limit is needed to protect the public health, safety and welfare from potential longer term impacts of the requested use in that location or to allow the city time to develop a regulation addressing the potential longer term

impacts of the requested use in that location; 2. The applicant agrees to sign a development agreement with the city confirming that (a) approval of the permit will not result in increased costs to the city if the property is later acquired by the city through eminent domain; (b) the use will be terminated at the applicant's expense on the date(s) stated in the permit, (c) the termination of the interim use as stated in the permit will create no rights to a nonconforming use and no rights to compensation for termination of the use or for the value of any structures of improvements related to the use, and (d) the applicant agrees to all conditions imposed by the city. No interim use permit shall be issued until a development agreement confirming these points is executed.

## Comprehensive Plan Governing Principle and/or Policies and Current History (if applicable):

Governing Principle #5 - Strengthen neighborhoods

Governing Principle #8 - Encourage mix of activities, uses, and densities

Econ. Dev. Policy #3 - Build on Existing Economic Strengths & Competitive Advantages
 S9: Encourage expansion of the city's tourism economy through efforts to expand in areas of current activity, such as in Canal Park, but also through marketing and investment in destination neighborhoods and iconic tourism experiences unique to Duluth

Future Land Use – Traditional Neighborhood: Characterized by grid or connected street pattern, houses oriented with shorter dimension to the street and detached garages, some with alleys. Limited commercial, schools, churches, and home-businesses. Parks and open space areas are scattered through or adjacent to the neighborhood. Includes many of Duluth's older neighborhoods, infill projects and neighborhood extensions, and new traditional neighborhood areas.

The site is developed consistent with the future land use as described and the applicant is not proposing alterations to the use.

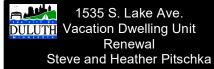
## **Review and Discussion Items:**

- 1) Applicant's property is located at 1535 S. Lake Ave. The proposed vacation dwelling units contains 4 bedrooms, which would allow for a maximum of 9 guests. This 1,316 square foot traditional home was constructed in 1923.
- 2) The applicant lives within the required distance and has notified the owners within 100 feet with their contact info.
- 3) The site has room for the required 3 of-street parking spaces in the garage and driveway. The applicant has indicated they will direct guests to park up to one motorhome or RV trailer on the street, which is allowed by the UDC.
- 4) A time limit on this Interim Use Permit ("IUP") is needed to minimize negative impacts to surrounding residential uses thereby causing damage to the public's health, safety and welfare. Section 50-20.3.U.7 states the IUP shall expire upon change in ownership of the property or in six years, whichever occurs first.
- 5) Applicant has obtained the City of Duluth Tourism Tax license, the Minnesota Department of Health Lodging License, have a Tax ID number, and a Hotel/Motel License. A City Fire Department inspection has been conducted, but an Operational Permit won't be issued until City Council has approved the Vacation Dwelling Unit Interim Use Permit and, therefore, this is recommended to be a condition of approval
- 6) Applicant must comply with Vacation Regulations (included with staff report), including providing information to guests on city rules (included with staff report as "Selected City Ordinances on Parking, Parks, Pets, and Noise").
- 7) No comments from citizens, City staff, or any other entity were received regarding the application.

## Staff Recommendation:

Based on the above findings, Staff recommends that Planning Commission recommend approval subject to the following:

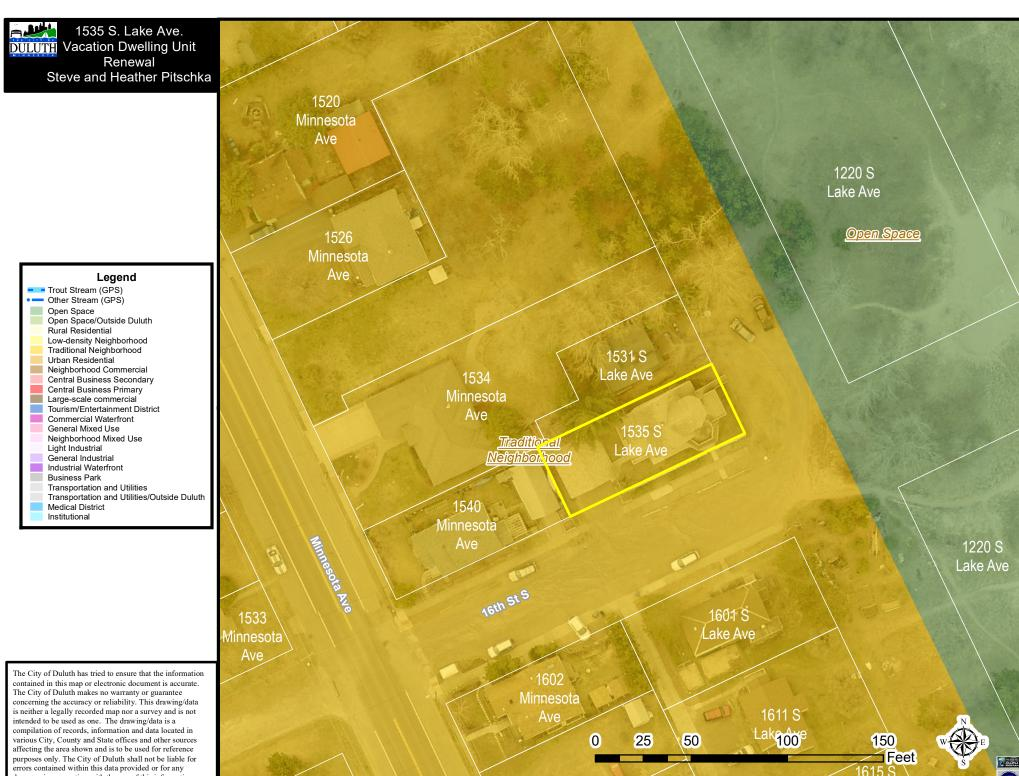
- 1) The Interim Use Permit shall not be effective until the applicant has received all required licenses and permits for operation; and
- 2) The applicant must provide a written disclosure to all guests stating that quiet hours shall be observed between the hours of 10 p.m. and 8 a.m. and the location of the nearest legal access to the Lake Superior beach; and
- 3) The applicant shall adhere to the terms and conditions listed in the Interim Use Permit document and provide evidence of compliance, which will be included in the resolution, and any modifications deemed necessary by the Land Use Supervisor, provided that no such administrative approval shall constitute a variance from Chapter 50.





The City of Duluth has tried to ensure that the information contained in this map or electronic document is accurate. The City of Duluth makes no warranty or guarantee concerning the accuracy or reliability. This drawing/data is neither a legally recorded map nor a survey and is not intended to be used as one. The drawing/data is a compilation of records, information and data located in various City, County and State offices and other sources affecting the area shown and is to be used for reference purposes only. The City of Duluth shall not be liable for errors contained within this data provided or for any damages in connection with the use of this information contained within.






Prepared by: City of Duluth Planning and Development Division, August 2, 2019. Source: City of Duluth.

damages in connection with the use of this information contained within.

Aerial photography flown 2016



Legend

1 Ft contour
10 Ft contour
Vacated ROW
Easement Type
Utility Easement
Other Easement
Zoning Boundaries
Floodplain (UDC)
General Flood Plain
Flood Way
Flood Fringe
Trout Stream (GPS)

The City of Duluth has tried to ensure that the information contained in this map or electronic document is accurate. The City of Duluth makes no warranty or guarantee concerning the accuracy or reliability. This drawing/data is neither a legally recorded map nor a survey and is not intended to be used as one. The drawing/data is a compilation of records, information and data located in various City, County and State offices and other sources affecting the area shown and is to be used for reference purposes only. The City of Duluth shall not be liable for errors contained within this data provided or for any damages in connection with the use of this information contained within.



