EXHIBIT CONCURRENT USE

PRIVATE SKYWALK IN CITY RIGHT-OF-WAY

Part of Second Street

PORTLAND DIVISION OF DULUTH



LEGEND = CONCURRENT USE AREA APPROVED BY: CITY ENGINEER DULUTH PROPERTAND DIVISION 51 EAST SECOND STREET SOUTHEASTERY LINE OF EAST 2ND STREET 15 BLOCK 48 BLOCK 47 **VACATED** ALLEY BLOCK 29 BLOCK 28 I hereby certify that this plan, specification, or report was prepared by me or under my

COPYRIGHT 2021 BY LHB, INC. ALL RIGHTS RESERVED.

State of Minnesota.

Signature:

Print Name: Paul A. Vogel

direct supervision and that I am a duly Licensed Land Surveyor under the laws of the

License # 44075

Date: 04/20/2021

DATE PREPARED: 04/20/2

PROJ NO: 180712

FILE: 180712 Concu

SHEET 1 of 1 SHEETS

PERFORMANCE

DRIVEN DESIGN.

LHBcorp.com

21 W. Superior St., Ste. 500 | Duluth, MN 55802 | 218.727.8446

LEGAL DESCRIPTION:

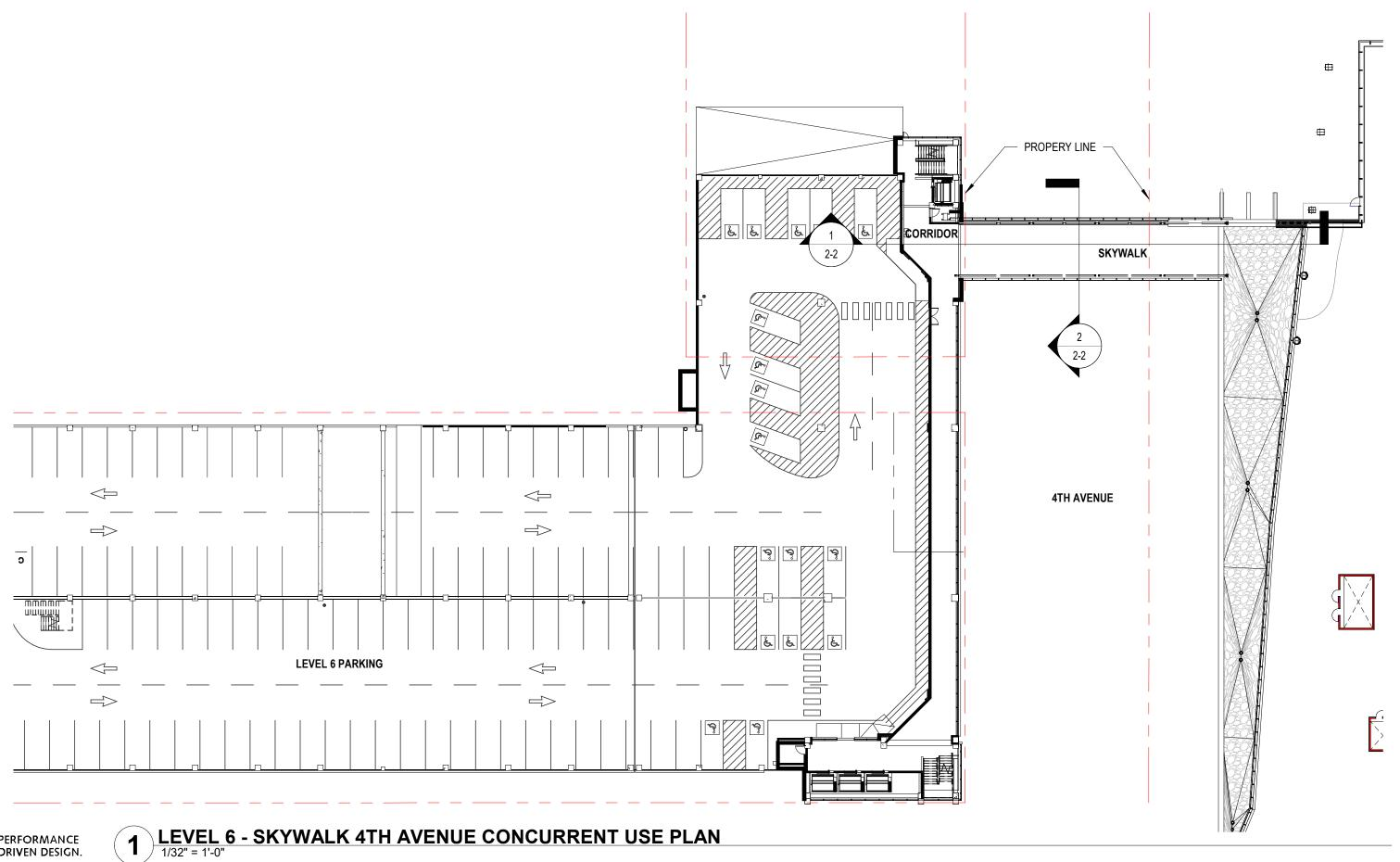
That part of Fourth Avenue East adjacent to Lot 16, Block 48 and Lot 1, Block 47, PORTLAND DIVISION OF DULUTH, City of Duluth, St. Louis County, Minnesota between two lines 88.00 feet and 112.00 feet southeasterly of the southeasterly line of Second Street said PORTLAND DIVISION OF DULUTH and between elevations 748.00 feet and 767.00 feet, North American Datum of 1988 (NAVD 88).

I hereby certify that this survey, plan, or report was prepared by me or under my direct supervision and that I am a duly Licensed Land Surveyor under the laws of the State of Minnesota.

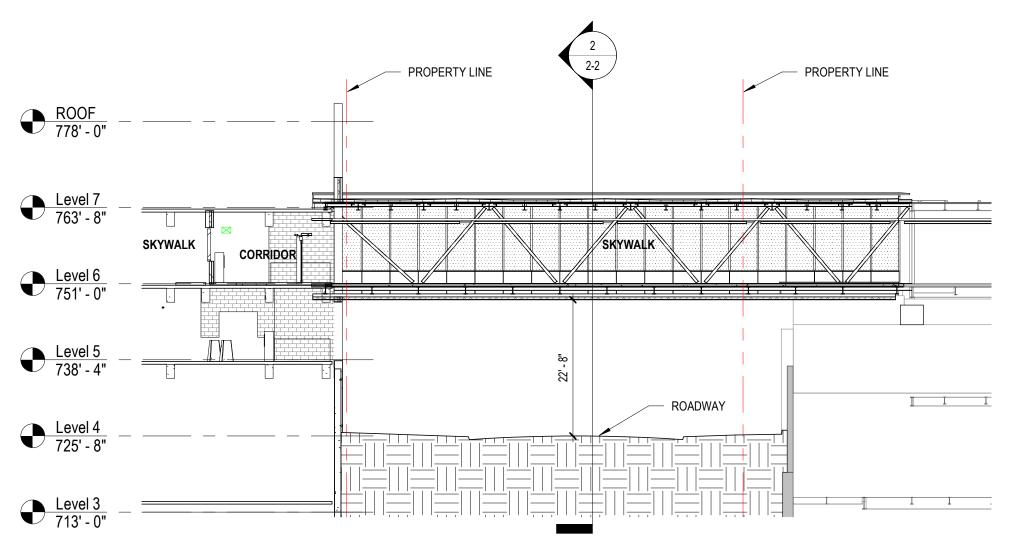
Paul A. Vogel

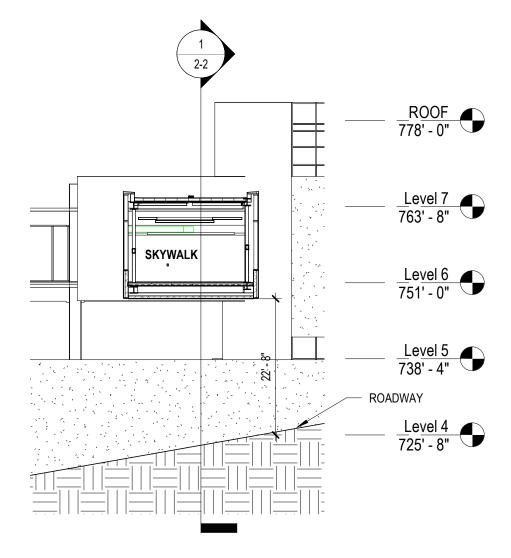
Signed_

Date <u>4/20/2021</u> Ligense No. 44075



PERFORMANCE DRIVEN DESIGN. LHBcorp.com





1 E/W SKYWALK SECTION
1/16" = 1'-0"

2 N/S SKYWALK SECTION
1/16" = 1'-0"

