

COPYRIGHT 2021 BY LHB, INC. ALL RIGHTS RESERVED.

LEGAL DESCRIPTION:

That part of Fifth Avenue East adjacent to Lot 81 northerly of a line 45.00 feet southerly of and parallel with the south line of alley adjacent to said Lot 81, East Third Street, DULUTH PROPER FIRST DIVISION, City of Duluth, St. Louis County, Minnesota; lying between two lines 26.00 feet southwesterly of and 32.00 feet southwesterly of the northeasterly line of said Fifth Avenue East.

AND

Those parts of Fifth Avenue East and East Fourth Street adjacent to Lot 81 and Lot 82 East Fourth Street, DULUTH PROPER FIRST DIVISION, City of Duluth, St. Louis County, Minnesota; lying between two lines 26.00 feet southwesterly of and 32.00 feet southwesterly of the northeasterly line of said Fifth Avenue East.

AND

Those parts of Fifth Avenue East and East Fifth Street adjacent to Lot 82 East Fifth Street, DULUTH PROPER FIRST DIVISION, City of Duluth, St. Louis County, Minnesota; lying between two lines 26.00 feet southwesterly of and 32.00 feet southwesterly of the northeasterly line of said Fifth Avenue East. The northwesterly sideline being prolonged or shortened to terminate 17.50 feet northwesterly of the northwesterly line of said Lot 82.

AND

Those parts of East Fifth Street and Fifth Avenue East adjacent to Lots 82 thru 90, even numbers, East Fifth Street, DULUTH PROPER FIRST DIVISION, City of Duluth, St. Louis County, Minnesota; lying between two lines 11.50 feet northwesterly of and 17.50 feet northwesterly of the southeasterly line of said East Fifth Street. The southwesterly sideline being prolonged or shortened to terminate 26.00 feet southwesterly of the southwesterly line of said Lot 82. The northeasterly sideline being prolonged or shortened to terminate 24.00 feet northwesterly line of Lot 90, said East Fifth Street.

AND

That part of East Fifth Street adjacent to Lot 90, East Fifth Street, DULUTH PROPER FIRST DIVISION, City of Duluth, St. Louis County, Minnesota; lying between two lines 18.00 feet northeasterly of and 24.00 feet northeasterly of the southwesterly line of said Lot 90. The northwesterly sideline being prolonged or shortened to terminate 11.50 feet northwesterly of the southeasterly line of said East Fifth Street.

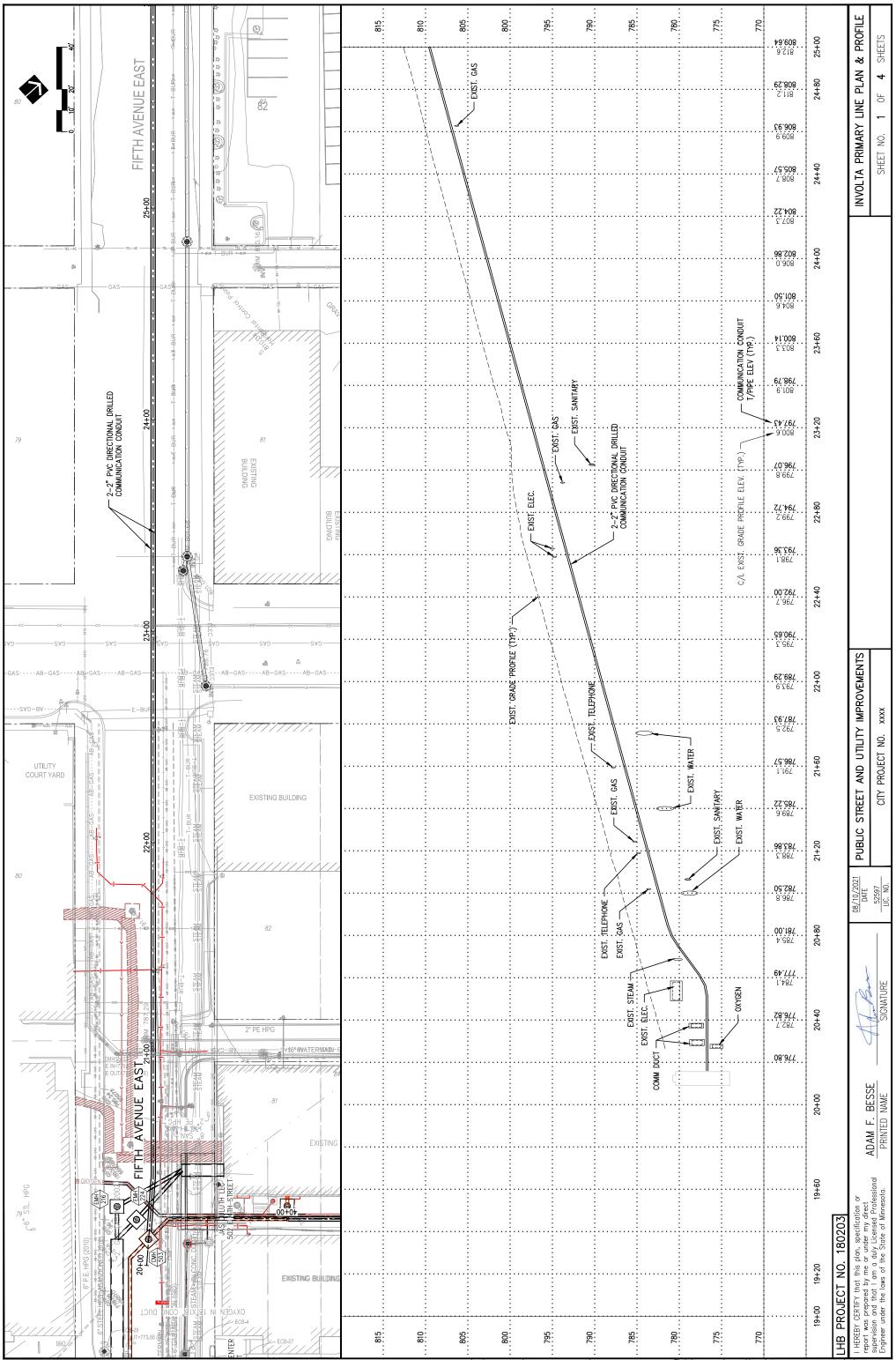
AND

The southwesterly 8.5 feet of Sixth Avenue East and East Fourth Street adjacent to Lot 16 of Block 71, PORTLAND DIVISION OF DULUTH, Lot 16 of Block 91, PORTLAND DIVISION OF DULUTH, Lot 16 of Block 92, PORTLAND DIVISION OF DULUTH, Lot 95 East Fourth

Street, DULUTH PROPER FIRST DIVISION and Lot 96 East Fifth Street, all in the City of Duluth, St. Louis County, Minnesota. The northwesterly sideline being prolonged or shortened to terminate 68.00 feet northwesterly of the southeasterly line of said Lot 96, East Fifth Street. The southeasterly sideline being prolonged or shortened to terminate 61.00 feet northwesterly line of said Lot 16, Block 71.

I hereby certify that this survey, plan, or report was prepared by me or under my direct supervision and that I am a duly Licensed Land Surveyor under the laws of the State of Minnesota.

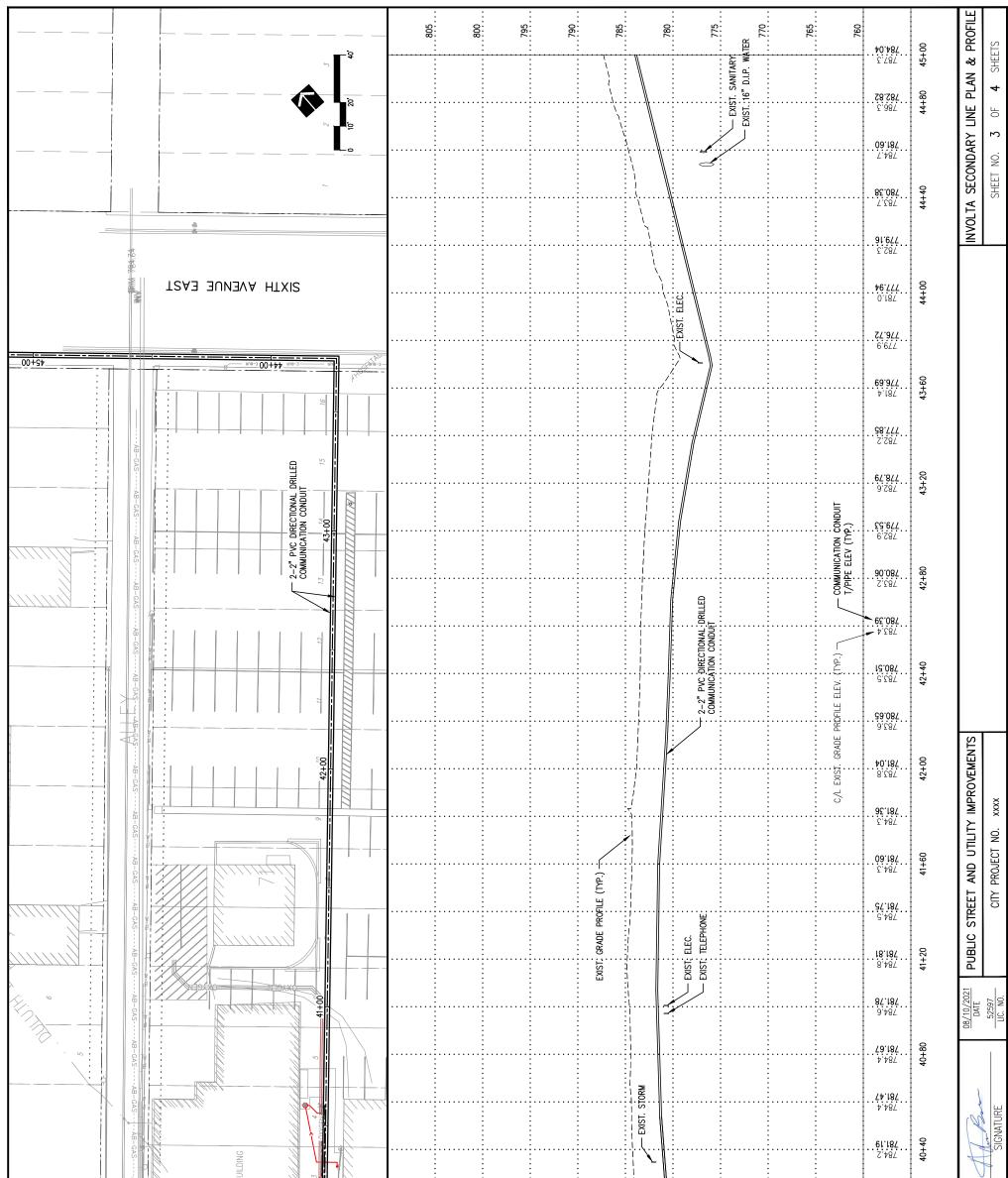
Paul A. Vogel Signed_ 9/03/2021 License No. 44075 Date_



PLOT DATE: 8/10/2021 11:48:28 AM FLE: 0:/18Proj/180203/600 Drawings/C/_Cl=2 Duct Bank - Private Set/180203 Duct Bank 22- (Plan & Profile).dwc

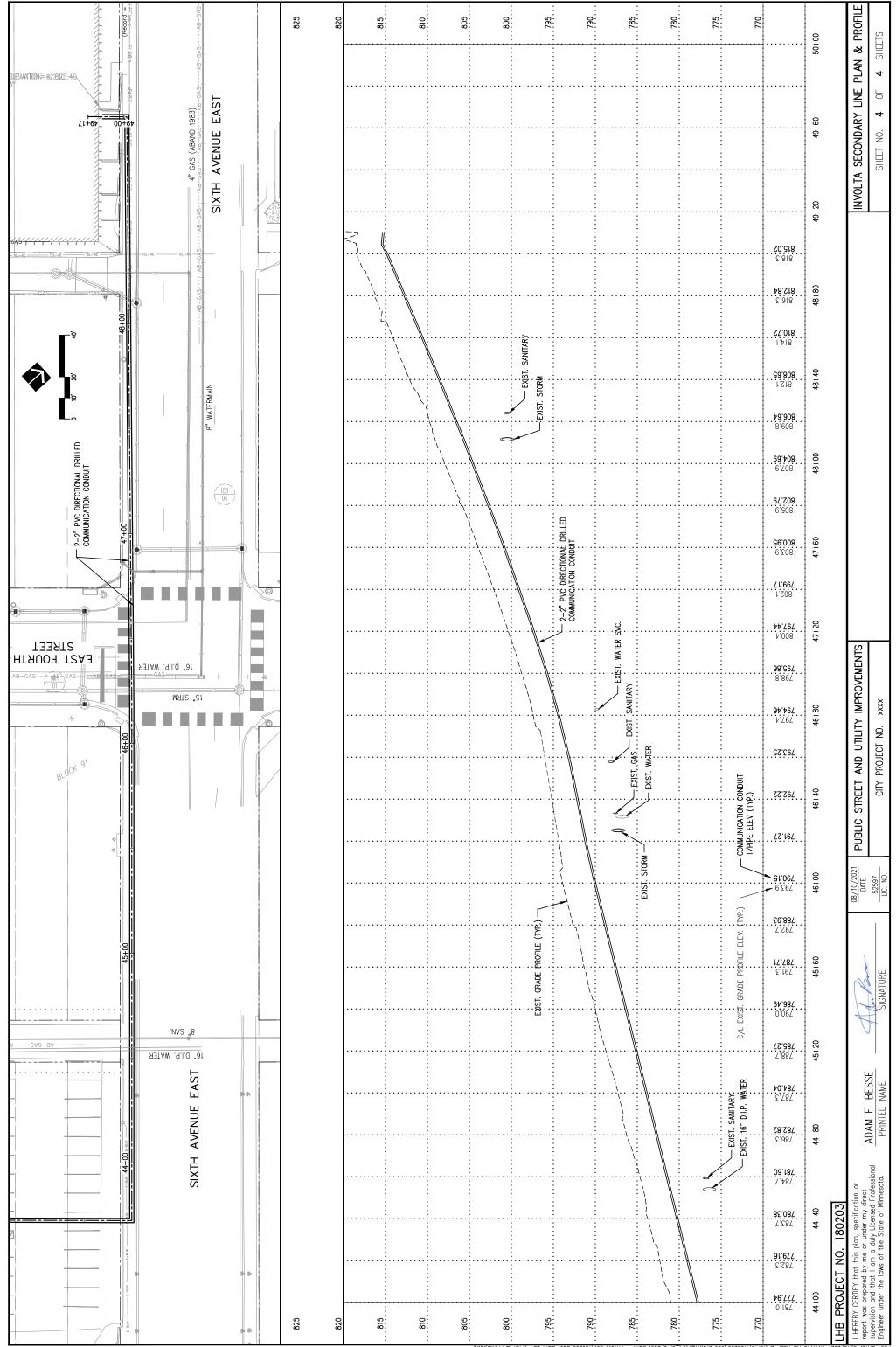


PLOT DATE: 8/10/2021 11:22:51 AM FILE: 0:/18Proj/180203/600 Drawings/C/_CI-2 Duct Bank - Private Set/180203 Duct Bank 22- (Plan & Profile).dwc



E HPG	 		<i>A</i> F. BESSE VTED NAME
			dal ADAM PRINT
			203
		39+20	T NO. 1802 at this plan, spe by me or under 1 am a duly Lice aws of the State
		39+00	ROJECT CERTIFY th prepared and that nder the lo

PLOT DATE: 8/10/2021 11:20:25 AM FILE: 0:/18Proj/180203/600 frowings/C/_CI-2 Duct Bank - Frivate Set/180203 Duct Bank 22- (Plan & Profile).4wd



PLOT DATE: 8/10/2021 11:12:13 MA FILE: 0;/18Proi/180203/600 Drawings/C/_CI-2 Duct Bank - Private Set/180203 Duct Bank 22- (Plan & Profile).dwa